

Colour in the map using 4 different colours to show the climate zones of the world. Don't forget to colour the key. Then, cut out the animals below and stick them onto the map where the animals would live in their different climates.



# Animals Around the World (A4)

Colour in the map using 4 different colours to show the climate zones of the world. Don't forget to colour the key. Then, cut out the animals below and stick them onto the map where the animals would live in their different climates.






C Geography | Year 2 | What a Wonderful World! |Hot and Cold Climates of the World | Lesson 4




Colour in the map using 4 different colours to show the climate zones of the world. Don't forget to colour the key. Then, cut out the animals below and stick them onto the map where the animals would live in their different climates.





Colour in the map using 4 different colours to show the climate zones of the world. Don't forget to colour the key. Then, cut out the animals below and stick them onto the map where the animals would live in their different climates.






Geography | Year 2 | What a Wonderful World! |Hot and Cold Climates of the World | Lesson 4




Colour in the map using 4 different colours to show the climate zones of the world. Don't forget to colour the key. Then, cut out the animals below and stick them onto the map where the animals would live in their different climates.



# Animals Around the World (A4)

Colour in the map using 4 different colours to show the climate zones of the world. Don't forget to colour the key. Then, cut out the animals below and stick them onto the map where the animals would live in their different climates.






t Geography I Year 2 I What a Wonderful World! IHot and Cold Climates of the World I Lesson 4




Colour in the map using 4 different colours to show the climate zones of the world. Don't forget to colour the key. Then, cut out the animals below and stick them onto the map where the animals would live in their different climates.





Colour in the map using 4 different colours to show the climate zones of the world. Don't forget to colour the key. Then, cut out the animals below and stick them onto the map where the animals would live in their different climates.





**Geography** I Year 2 I What a Wonderful World! IHot and Cold Climates of the World I Lesson 4



Colour in the map using 4 different colours to show the climate zones of the world. Don't forget to colour the key.



